### IMPACT AREAS SUMMARY

### West Runcorn Employment Growth Area

LCR Growth Sector Focus: Advanced Manufacturing / Low Carbon Energy

New & Renewed Employment Land: 82 Hectares Key Sites:

- 22 Ha Port Of Runcorn Expansion Land
- 20 Ha Port Of Weston
- 30 Ha+ INOVYN World Class Chemical & Energy Hub - Serviced Plots
- Connectivity Opportunities:
- Weston Point Expressway Reconfiguration
- Rail Freight Connectivity & Sidings

### 2 Halton Lea Healthy New Town

LCR Growth Sector Focus: Health & Life Sciences / Visitor Economy

New Homes: 520

key Sites:

- 5.5 Ha East Lane, Residential Led Mixed Use Site
- 11 Ha Halton Health & Wellbeing Campus
- Runcorn Shopping Centre Retail Opportunities
- Connectivity Opportunities:
- Town Centre Access & Connectivity Improvements
- Central Expressway Halton Lea Entrance Feature

### **3** Astmoor Business Park

LCR Growth Sector Focus: Maritime & Logistics / Advanced Manufacturing

New & Renewed Employment Land: 23 Hectares Key Sites:

- 7 Ha Central Redevelopment Area
- 10 Ha Astmoor East Employment Renewal Area

Connectivity Opportunitie

Astmoor Boulevard

• Estate Footpath Remodelling

### 4 West Bank

LCR Growth Sector Focus: Maritime & Logistics / Advanced Manufacturing / Visitor Economy New & Renewed Employment Land: 13 Hectares New Homes: 150

Key Sites:

- 4 Ha West Bank Waterfront, Mixed Use Commercial Site
- 2 4 Ha New Local Retail Centre, Community & Visitor Hub
- 6 Ha+ West Bank Employment Renewal Area
- 3 Ha Residential Neighbourhood Extension Connectivity Opportunities:
- Silver Jubilee Bridge Sustainable Transport Corridor (West Bank section)
- Mersey Gateway Bridge West Bank Link Road

### **5** Widnes Waterfront

LCR Growth Sector Focus: Maritime & Logistics / Advanced Manufacturing / Visitor Economy New & Renewed Employment Land: 30 Hectares New Homes: 670

Key Sites

• 16 Ha Gorsey Point Employment Site

- 7 Ha Routledge Residential Led Mixed Use Site
- 9 Ha Gateway View Waterfront Employment Site
- Connectivity Opportunities:
- Widnes Gyratory Remodelling
  A562 Gorsey Point / Widnes Waterfront Link Road

### Southern Widnes

LCR Growth Sector Focus: Advanced Manufacturing / Financial & Professional Services New & Renewed Employment Land: 12 Hectares New Homes: 215 Key Sites:

- 5 Ha Moor Lane Roadside Commercial Frontage
- 3 Ha Moor Lane / Victoria Road Housing Opportunity Area
  4 Ha Ditton Road East Employment Renewal Area
- Connectivity Opportunities:
- Silver Jubilee Bridge Sustainable Transport Corridor (Victoria Road section)
- Moor Lane Street Scene Enhancement

### **Ditton Corridor**

### LCR Growth Sector Focus: Maritime & Logistics / Advanced Manufacturing

New & Renewed Employment Land: 46 Hectares

New Homes: 550

- Key Sites:
- 3MG Phase 1/2: Development of Remainder of 1.4m Sqft at Viking Park and 650,000 Sqft at HBC Field & Speke Approach
- 24 Ha 3MG Phase 3 A562 Frontage Employment Site
- Halebank Residential Development Oppurtunities
   <u>Connectivity Opportunities:</u>
- West Widnes Access & Connectivity Project, including A562 Widnes West Jct. Improvements

1 West Runco

Ditton Station Reopening

### Development and Investment Opportunities in Halton 2017-2027



8 Runcorn Old Town Centre

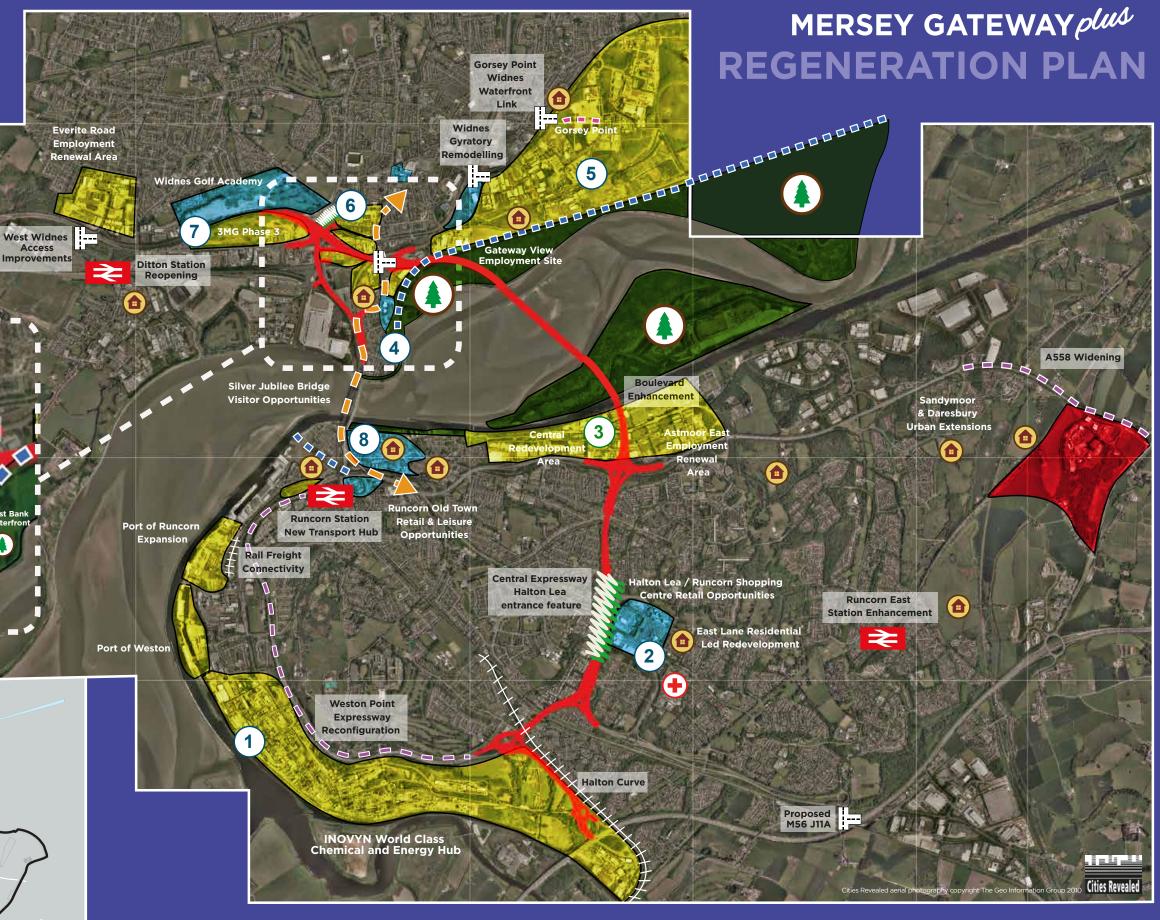
LCR Growth Sector Focus: Visitor Economy / Financial & Professional Services

New & Renewed Employment Land: 6.3 Hectares New Homes: 530

- Key Sites:
- Runcorn Station Quarter, 4Ha Mixed Use Retail & Commercial Development
- Runcorn Old Town Centre Retail, Leisure & Commercial Opportunities
- Old Town Catchment Residential Opportunities Connectivity Opportunities:
- Runcorn Station Multi-Modal Passenger Transport Hub & Improved Visitor Offer
- Silver Jubilee Bridge Sustainable Transport Corridor (Runcorn Old Town section)
- Runcorn Old Town Centre Street Scene improvements



© Crown copyright and database rights 2017 Ordnance Survey 100018552



#### **Productivity:**



#### **Connectivity:**

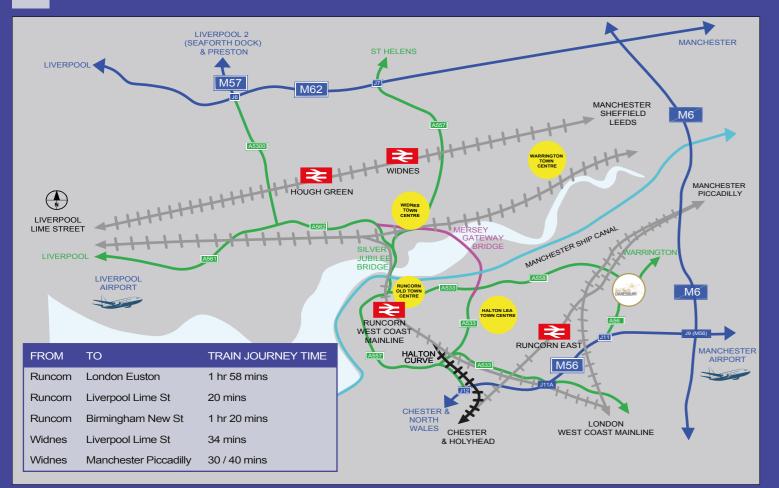
- SJB Cross River Sustainable Transport Corridor
  - Mersey Gateway Project Route
- New or Improved Rail Link
- New or Improved Strategic Road Jct
- ■ New or Improved Road
- $\Box$   $\Box$   $\Box$  Canal Link Restoration Opportunity

#### Place:

- New Homes
   New Retail / Leisure / Mixed Use Area
   Halton Health & Wellbeing Campus
   Mid-Mersey Estuary Park
- Landscape Quality Area
  - ndscape Quality Area



## Strategic Context



# **2** Impact Areas

Eight regeneration and investment 'Impact Areas' linked to the Mersey Gateway Project have been identified. These are places where the new crossing and the reconfigured road network will unlock land for new development opportunities and reposition the area for further growth. Alongside these opportunities, key infrastructure and enabling projects are also being identified that will be brought forward to complement and support growth Together these Impact Areas have the potential to deliver approximately

- 200 Hectares of new and repositioned employment land
- 20,000 jobs (created or safeguarded)
- 3000 new homes

To illustrate the scale and scope of the ambition and the huge potential of these Impact Areas to transform the South of the City Region and beyond, five stand out place-shaping projects have been identified.

### **INOVYN WORLD CLASS** CHEMICAL AND ENERGY HUB

INOVYN is part of the Ineos Group of companies. Ineos is a €3.5 billion turnover company. INOVYN aspires to create a managed, multi-use facility of regional and national significance in Runcorn. The new facility would be attractive to advanced manufacturing and semi-tech companies, companies with high power demands and chemical and related activities which would benefit from access to INOVYN's downstream products and on site facilities.

### SILVER JUBILEE BRIDGE (SJB) SUSTAINABLE TRANSPORT CORRIDOR

The projected transfer of 80% of cross river vehicle traffic to the new Mersey Gateway Bridge provides a unique opportunity to not only redefine the function of the iconic SJB but also rediscover the historic heart of Halton. The SJB can become more focussed as a 'local link' which promotes cross river walking, cycling and public transport. This new sustainable transport corridor stretches from Runcorn Old Town to Widnes Town Centre and will be delivered in phases. It has potential to change the way we move between our towns and open new commercial frontage and residential opportunities, particularly within the West Bank area of Widnes.

### THE MERSEY MULTI MODAL GATEWAY (3MG) Phase Three

Within the A562 Ditton Corridor there are approximately 24 Ha of redundant and underutilised land. These sites have the potential to continue the regional success story of the 3MG logistics hub in West Widnes and opportunities for advanced manufacturing. This also helps meet demand in the City Region for major commercial sites and drive forward growth in the wider South Liverpool corridor.

### THE MID-MERSEY ESTUARY PARK

This is an opportunity to significantly enhance the leisure and visitor economy offer, by defining and branding a new park.

This corridor links a necklace of existing green spaces, promenades and visitor destinations. These are connected by circular trails for walking and cycling, with key access points,

stretching from a redefined SJB to Town and the Bridgewater Canal: Arpley Bridge in Warrington Waterfront. By improving access and stimulating increased leisure use, the new park will introduce greater numbers of people to the landscape of the Mid-Mersey Estuary, challenging perceptions and creating an improved environment for investment.

### 'DESTINATION RUNCORN' **NEW STATION QUARTER** DEVELOPMENT

This is a unique opportunity to help realise the potential of Runcorn Mainline Station as a driver for growth and transport improvements. De-linking of the SJB highway approaches has the potential to release redundant highway and open up adjoining land to develop a new station quarter, comprising: new passenger and visitor facilities new transport interchange; improved linkages to Runcorn Old

### **3** Implementation and Delivery



Once construction of the Mersey Gateway is completed approximately 20 Hectares of residual project land will be returned to the Council. This will be available as a resource to contribute to implementation of this plan.

The key to Halton's successful track record of regeneration has been our open approach to collaboration and partnership working, particularly with private sector partners. We recognise that regeneration doesn't happen overnight or in isolation and investors deserve a red carpet, not red tape. We look to support investments through the contacts, resources and functions available to the Council. We also acknowledge the strengths of private sector partners and the dynamism and focus on viability and delivery that is brought to the table.

Our philosophy is that regeneration is not just about constructing buildings and transforming places. Wherever possible, we seek to add value for our local communities by securing local employment, training and apprenticeship opportunities to boost the local economy. Our success is based on promoting inclusive growth and changing lives for the better.

The Council has a proven track record of leadership, partnership working and delivery. Over the years, we have assembled an experienced, capable team of professionals who are able to respond rapidly to enquiries by providing tailored, bespoke programmes of assistance that meet the needs of investors.

and, new mixed use commercial and residential development. The Council is committed to explore the feasibility of this scheme which could redefine the Old Town and create an improved sense of arrival and impression of Runcorn, Halton and southern gateway into the Liverpool City Region.

## MERSEY GATEWAY plus REGENERATION PLAN 2017 - 2027

AMBITION ■ OPPORTUNITIES ■ CONNECTIVITY



LET'S TALK...

You can obtain further

information about

opportunities in Halton.

0151 511 7307

www.runcorn-widnes.com/merseygateway

EMAIL:

business@halton.gov.uk

### INTRODUCTION

I'm pleased to say that during the past five years, thousands of new jobs have been created in Halton by our expanding advanced manufacturing, logistics and service industries. It's estimated that almost £1bn has been invested in the area during that time. This unprecedented period of transformation and economic growth looks set to continue, as The Mersey Gateway Project further boosts commercial confidence in our area.

The Mersey Gateway Bridge will open in autumn 2017. It is a major infrastructure scheme that will provide a new six lane bridge over the River Mersey between the towns of Runcorn and Widnes. In addition, it will create a new transport route linking the Liverpool City Region, North Cheshire and the North West of England to the rest of the country. It will also bring about much needed traffic relief for the iconic, but aging, Silver Jubilee Bridge (SJB).

Mersey Gateway Regeneration Plan plus seeks to maximise the long term economic benefits from the new crossing for Halton and also contribute to the Liverpool City Region's (LCR) growth ambitions. It represents a new chapter in our continued transformation.

This document comprises three distinct elements:

- 1 It provides the strategic context for growth
- 2 It sets out a cohesive package of development and investment opportunities, it also identifies the key infrastructure and enabling projects that we are looking to bring forward to complement and support economic arowth
- 3 It concludes by outlining our approach to implementation and delivery.


In summary, this plan demonstrates our ambition to secure continued growth for Halton



Councillor Rob Polhill Leader, Halton Borough Council

Halton is strategically located in the economic triangle formed by Liverpool, Manchester and Chester connecting you to:

HALTON



This Plan seeks to utilise our assets and build on our strengths as a connected and innovative place.